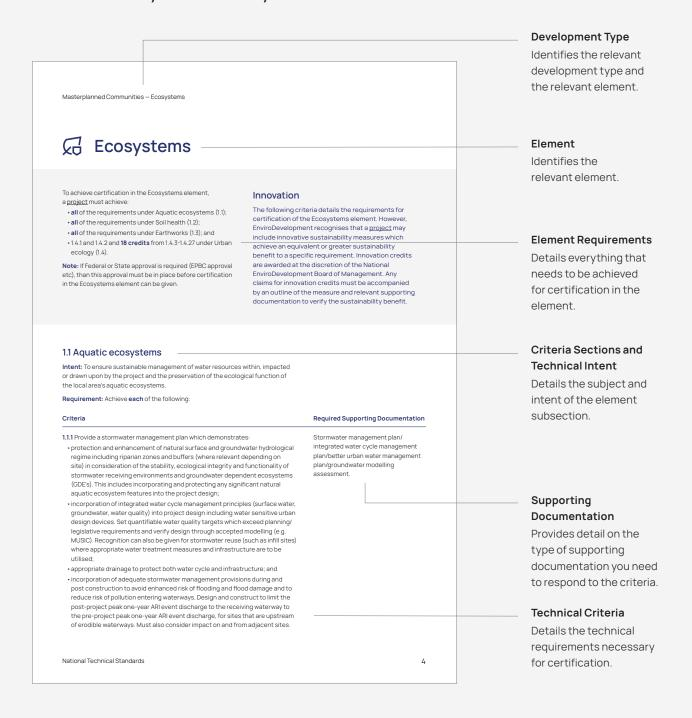






# Using this document

# The guide below provides useful tips on how to use this document easily and efficiently.



# The process

Our certification process has been developed and is routinely refined to ensure that each project's journey through the certification process is smooth, efficient and connected.

# 01. Expression of interest

- Meeting to discuss EnviroDevelopment and its applicability to the project.
- Access to EnviroDevelopment National Technical Standards and Application template.
- Overview of resources available to assist in preparation of submission.
- Copy of Application Spreadsheet and Fee Schedule.

# 02. Project registration

- Registration fee payable.
- Site specific workshop with developer and/or project team on the application of EnviroDevelopment and how the standards apply to the project.
- Anticipate scheduling for National EnviroDevelopment Board of Management review.
- Access to EnviroDevelopment application advice.
- Access to EnviroDevelopment team to undertake application on behalf of submitter.

# 03. Application submission

- Respond to any requests for further information following submission.
- Draft comments provided to applicant, with opportunity to respond / clarify prior to Board review.
- Commence early discussions on media release and announcement event.

# 04. Board review

• Respond to any requests for further clarification (if required).

# 05. Certification decision

- Licensing document, logos, and statutory declaration provided for signing.
- Announcement event / media announcement coordinated.
- Framed EnviroDevelopment certificate provided.
- Project added to the list of EnviroDevelopment certified projects on the website.
- Supplied with EnviroDevelopment
- marketing material.
- Certification fee payable.

# 06. Ongoing certification (Annual)

- Project specific support to build the project's EnviroDevelopment branding strategy.
- Annual recertification process undertaken.
- Recertification fee payable.

# Submitting an application: What you need to know

# The basics

Each project should demonstrate compliance with the essential requirements as featured in this booklet.

To be recognised as a certified EnviroDevelopment, projects must meet at least four of the elements as part of a certification.

EnviroDevelopment applications will be processed within six to eight weeks of receipt of all documentation and supporting information.

## Criteria

- If a particular criteria is not relevant to the project, mark the column 'not applicable' and provide reasoning why the criteria is not applicable or feasible in this instance. If a requirement is not addressed at all, with no reasoning provided, it will be determined by the National EnviroDevelopment Board of Management that this requirement has not been met.
- Examples used within the element criteria are
- Not exclusive and are intended as a compliance guide only.
- Each requirement is equal to one credit, unless otherwise stated.
- When the EnviroDevelopment National Technical Standards are reviewed and a revised set of standards is released, a certified EnviroDevelopment is required to demonstrate how the project's future stages will comply with the revised EnviroDevelopment Technical Standards. The revised standards will not apply retrospectively (i.e. to those dwellings/buildings already approved/built) and applicants will not be required to undertake further baseline studies such as further ecological assessment studies. The National EnviroDevelopment Board of Management shall retain the right to vary or amend the application of this requirement at its absolute discretion.

## When should I apply?

- You should make contact with your local EnviroDevelopment Coordinator as early as possible to discuss the project and its eligibility.
- Usually, EnviroDevelopment applications are processed at least three months prior to the release of the first phase of the project for sale or commencement of leasing.
- You can delay the commencement of the term of your project's EnviroDevelopment license by up to six months to coincide with a specific project milestone.
- Preliminary certification may be available to projects that choose to apply for certification prior to receiving a development approval/planning permit.
- Where a project has obtained preliminary EnviroDevelopment certification (subject to the final development approval), supplementary documentation must be submitted after the development approval/ planning permit is received, highlighting any changes made since the preliminary certification.

### What do I need to provide?

An application for EnviroDevelopment certification should include:

- a completed Application Template (available from your local EnviroDevelopment Coordinator or by emailing info@envirodevelopment.com.au); and
- supporting documentation that clearly demonstrates compliance and future delivery of initiatives to satisfy the EnviroDevelopment standards.

## Costs Associated with EnviroDevelopment Certification

An EnviroDevelopment fee schedule is available from your local EnviroDevelopment Coordinator or by emailing info@envirodevelopment.com.au

Recertification fee – 20% of the original certification fee (payable annually until project elects to let certification lapse).

#### **Annual Recertification Process**

To renew EnviroDevelopment certification, the developer will be required to submit, four weeks before the renewal date:

- a completed renewal form;
- the renewal fee;
- · signed statement; and
- all appropriate documentation detailing any changes in the project that may affect the basis upon which the EnviroDevelopment license was granted from the time of the initial certification to the end of the period of renewal.

# **EnviroDevelopment Compliance**

The following information details EnviroDevelopment's compliance mechanisms and procedures to ensure the integrity of EnviroDevelopment certification and the continued compliance of certified projects.

- EnviroDevelopment certified projects may be subject to random site checks.
- At the National EnviroDevelopment Board of Management's discretion, further information may be requested from the project at any stage during its certification.
- Developers of EnviroDevelopment certified projects must advise the UDIA within 10 business days of any changes made, or proposed to be made, to the proposed or existing project which may affect eligibility for EnviroDevelopment certification.

- If the National EnviroDevelopment Board of Management has concerns regarding compliance with the standards (or any aspect of the certification) or breach of the licensing agreement, the UDIA will advise the developer (licensee) of these concerns and request evidence of compliance within 10 business days of the notice.
- EnviroDevelopment certification may be revoked if the National EnviroDevelopment Board of Management is not satisfied that the certified EnviroDevelopment is meeting the requirements and the spirit of EnviroDevelopment. In the instance of non-conformance, the licence will be revoked and the application and licensing fees will not be refunded. There may also be cause to make public statements about such non-compliance to protect the broader integrity of EnviroDevelopment.
- The developer may be declared by the National EnviroDevelopment Board of Management to be ineligible for EnviroDevelopment certification for any project for a period of two years if found to breach the agreement or provide incorrect or false statements. Similarly, any third parties or consultants found to be providing substantially incorrect or false statements or evidence for the purpose of EnviroDevelopment certification may be declared by the National EnviroDevelopment Board of Management to be ineligible to provide evidence for EnviroDevelopment certification for a period of two years.
- The use of the EnviroDevelopment logo system is protected and action will be taken against persons or organisations found to be fraudulently representing a project, or a component of a project, as an EnviroDevelopment, or fraudulently representing any other product as EnviroDevelopment certified or endorsed.
- EnviroDevelopment certification is not an alternative to compliance with all Federal, State and Local legislative and regulatory requirements. EnviroDevelopments must fulfil all relevant legislative and regulatory requirements.

# Further questions?

An EnviroDevelopment Coordinator is available to answer all queries on the certification process, and will provide timely and accurate advice. Contact details for local EnviroDevelopment Coordinators are available via the relevant UDIA state office or at envirodevelopment. com.au. Additional resources, such as case studies, a list of EnviroDevelopment Professionals and facilitation of a workshop discussion specific to a project's EnviroDevelopment application, can also be provided upon request.

# Become an Envirodevelopment Professional

The EnviroDevelopment Professional program is designed to provide formal recognition of property development professionals who have undertaken a course in EnviroDevelopment and are part of a sustainability network.

EnviroDevelopment Professionals can assist by:



Being an active member of a project team who is pursuing EnviroDevelopment certification and provide advice on how the project may be eligible for certification.



Providing assistance in coordinating an EnviroDevelopment application.



Providing assistance in collating documentation for an EnviroDevelopment recertification.

A current directory of EnviroDevelopment Professionals is available on the EnviroDevelopment website. To register for training to become an EnviroDevelopment Professional, visit envirodevelopment.com.au.

Enviro Development XProfessional

# Which development type are you?

It's really important that you identify which type of development your project is before you go any further in the certification process.



# Masterplanned Communities

Projects primarily used for residential purposes and containing more than 1,500 dwellings.



### **Residential Subdivisions**

Projects primarily used for residential purposes and containing less than or equal to 1,500 dwellings.



# Seniors Living

Projects primarily used for seniors living or retirement living.



# **Multi-Unit Residential**

Projects with two or more attached dwellings



# Mixed Use

Projects with two or more attached dwellings.



### Industrial

Projects primarily used for industrial purposes.



### Retail

Projects primarily used for retail purposes.



# Education

Projects primarily used for educational purposes (e.g. primary or secondary school campuses or buildings, university campuses or buildings).



# Commercial

Projects primarily used for commercial purposes.



# Health and Aged Care

Projects primarily used for healthcare and aged care purposes (e.g. hospitals, medical centres, aged care facilities).



# Commercial

# **Essential requirements**

# To be eligible for certification, each <u>project</u> must demonstrate compliance against the following essential requirements:

- **a.** Establish a community education program targeting residents/tenants/users which specifically addresses:
  - information regarding the waste hierarchy of reduce, reuse, and recycle;
  - energy and water efficiency; and
  - use of environmentally responsible materials, emissions and maintenance.

Example mechanisms include interpretive signage, fact sheets, and end user manuals.

- b. Demonstrate that an ecological net gain will be achieved for the project in relation to local native vegetation communities and fauna habitat resources. This must include identifying and implementing appropriate strategies prior to commencement of works.
- C. Where relevant, recycle and reuse all vegetative debris on site (e.g. for landscaping or composting purposes). If not feasible, arrangements should be made for vegetative debris to be transported for reuse or disposed of by a licensed recycler or reprocessor. There should be no pit burning of green waste on site.

- **d.** Demonstrate assessment of solar orientation options to provide best practice solar access opportunities.
- **e.** Demonstrate how the project will reduce greenhouse gas emissions beyond regulatory requirements.
- f. Demonstrate how the project will reduce <u>potable</u> water consumption for irrigation.
- **g.** Demonstrate how community consultation and feedback has been incorporated into the project's design or activities.

# 

To achieve certification in the Ecosystems element, a <u>project</u> must achieve:

- all of the requirements under Aquatic ecosystems (1.1);
- all of the requirements under Site analysis and earthworks (1.2); and
- 1.3.1, 1.3.2 and 1.3.3, and **six credits** from 1.3.4-1.3.17 under Urban ecology (1.3).

**Note:** If Federal or State approval is required (EPBC approval etc), than this approval must be in place before certification in the Ecosystems element can be given.

# Innovation

The following criteria details the requirements for certification of the Ecosystems element. However, EnviroDevelopment recognises that a <u>project</u> may include innovative sustainability measures which achieve an equivalent or greater sustainability benefit to a specific requirement. Innovation credits are awarded at the discretion of the National EnviroDevelopment Board of Management. Any claims for innovation credits must be accompanied by an outline of the measure and relevant supporting documentation to verify the sustainability benefit.

# 1.1 Aquatic ecosystems

**Intent:** To ensure sustainable management of water resources within, impacted or drawn upon by the project and the preservation of the ecological function of the local area's aquatic ecosystems.

Requirement: Achieve each of the following:


# Criteria

1.1.1 Provide a stormwater management plan which demonstrates:

- protection and enhancement of natural surface and groundwater hydrological regime including riparian zones and buffers (where relevant depending on site) in consideration of the stability, ecological integrity and functionality of stormwater receiving environments and groundwater dependent ecosystems (GDE's). This includes incorporating and protecting any significant natural aquatic ecosystem features into the project design;
- incorporation of integrated water cycle management principles (surface water, groundwater, water quality) into project design including water sensitive urban design devices. Set quantifiable water quality targets which exceed planning/legislative requirements and verify design through accepted modelling (e.g. MUSIC). Recognition can also be given for stormwater reuse (such as infill sites) where appropriate water treatment measures and infrastructure are to be utilised;
- appropriate drainage to protect both water cycle and infrastructure; and
- incorporation of adequate stormwater management provisions during and post construction to avoid enhanced risk of flooding and flood damage and to reduce risk of pollution entering waterways. Design and construct to limit the post-project peak one-year ARI event discharge to the receiving waterway to the pre-project peak one-year ARI event discharge, for sites that are upstream of erodible waterways. Must also consider impact on and from adjacent sites.

# **Required Supporting Documentation**

Stormwater management plan/ integrated water cycle management plan/better urban water management plan/groundwater modelling assessment.



# **Required Supporting Documentation**

- **1.1.2** Demonstrate that any herbicide or pesticide use is undertaken in such a way to avoid contamination of aquatic ecosystems. Applicant is to demonstrate that:
  - alternative pest control measures have been considered with the intent to avoid/minimise use of pesticides and herbicides;
  - any use of herbicides and pesticides can be undertaken safely, with conservation benefit outweighing risk of harm; and
  - potential environmental impacts of herbicide/chemical use have been considered and that significant impacts are not anticipated.

Statement outlining steps to minimise use of pesticides, herbicides and artificial fertilisers and/or weed management plan.

# 1.2. Site analysis and earthworks

**Intent:** To reduce disturbance of construction works on the site's natural topography and nearby waterways.

Requirement: Achieve each of the following:

#### Criteria

# **Required Supporting Documentation**

- 1.2.1 Conduct thorough site analysis prior to planning and design to identify:
  - · areas of prime ecological significance;
- presence of local native flora and fauna as well as pest species;
- habitat areas and/or connections between habitat areas;
- opportunities for re-vegetation; and
- opportunities for vegetation retention.

The project must adequately consider and preserve significant areas based on the advice of this report.

- **1.2.2** If identified through site analysis, demonstrate that the project incorporates impact mitigation measures targeting <u>threatened species</u> such as Koala (Phascolarctos cinereus). Measures include fauna friendly fencing, establishment of refuge habitat, domestic animal management protocols to protect native fauna and traffic calming devices.
- **1.2.3** The project is planned, designed and constructed in manner that achieves a balanced earthworks outcome (no spoil or import). Where spoil is generated it shall be disposed of in a location requiring import and not to landfill.

**Note:** Projects which require importation of fill for groundwater or other environmental considerations may apply for discretion under this criteria.

- **1.2.4** Plan, implement and maintain effective erosion and sediment control measures during construction and operation. As a minimum, these should exceed relevant legislative and regulatory requirements.
- **1.2.5** Ensure appropriate staging of earthworks to ensure bare earthworks are avoided in high-risk areas of the site during dominant rainfall periods and the area and duration of bare earthworks is minimised during construction.


Site analysis outlining areas which require protection Ecological Context report/report section and/or Ecological Assessment Report.

Detailed measures with supporting information including Ecological Assessment report.

Statement from engineer.

Erosion and sediment control plan / soil and water management plan, staging plan and statement of compliance from an appropriately qualified professional.

Statement from engineer.



# **Required Supporting Documentation**

**1.2.6** Design and construct street layout to respond sensitively to the existing landform and topography.

Pre and post civil contour maps.

**Note:** The achievement of this criteria should be balanced with solar orientation and other sustainability considerations including walkability/accessibility outcomes.

**1.2.7** Where there is contamination identified on site, employ best practice techniques to remediate contaminants including rehabilitation to meet regulatory requirements and suit future uses.

Contamination report and details on remediation actions.

# 1.3 Urban ecology

**Intent:** To ensure there is a comprehensive strategy for the project that retains the existing ecological attributes and functions of the site or creates new opportunities for the establishment or restoration of degraded ecosystem values and functions.

Requirement: Achieve each of the following:

## Criteria

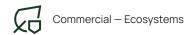
# **1.3.1** Demonstrate that <u>environmental weeds</u> will not be utilised in landscaping works.

- **1.3.2** Reduce urban heat island effect. This needs to be demonstrated through adoption of at least 5 of the following options:
  - reduction of hardstand areas:
  - consideration of roof reflectiveness, material and area;
  - consideration of road reflectiveness;
  - utilisation of different materials for construction (e.g. open-grid pavement);
  - incorporation of breezeways and greenways;
  - provision of shading to roads, footpaths and bicycle paths;
  - maximising vegetative cover;
  - WSUD outcomes; and/or
  - green (vegetated) or shaded surfaces.

# $Required \, Supporting \, Documentation \,$

Statement from registered landscape architect/ horticulturalist.

Evidence from environmental science professional, registered landscape architect (or related professional) and plans. <u>Design guidelines</u> should also be included if measures include requirements regarding roof colour.



### **Required Supporting Documentation**

- **1.3.3** Contribute <u>Green Infrastructure</u> for public and private use within the project. Total <u>Green Infrastructure</u> area must equal 20% of the total site area. <u>Green Infrastructure</u> contribution can only be made up of the following:
  - in ground planting (retained);
  - in ground planting (new);
  - green wall;
  - green facade;
  - planters (on structure); or
  - · green roof.

Evidence in landscape plans to show total area of Green Infrastructure

# Requirement: Achieve at least six credits from the following options:

- **1.3.4** Develop a climate change risk assessment for the site which considers the following factors which are directly relevant to the project site including:
  - · flooding;
  - sea level rise;
  - consideration of extreme events;
  - · biodiversity decline; and
  - bushfire hazards.
- **1.3.5** Locate on a <u>brownfield site</u> or site that had been <u>significantly modified</u> from its natural state and had little or limited existing ecological value.
- 2 credits >75% of the site area has been significantly modified.

3 credits - brownfield site.

**Note:** This credit is not available for sites that have been cleared of vegetation as part of the current project, or a previous phase of a broader project of which the current project is part, or if the site was cleared of vegetation by the proponent for any reason in the 10 years prior to the EnviroDevelopment application date.

- 1.3.6 The project is a refurbishment (2 credits).
- **1.3.7** All plant species introduced to the site for landscaping <u>public spaces</u> (excluding those areas designated for turfed recreation areas), or for landscaping private areas prior to sale are <u>locally native</u>. Plant selection should consider flora that provide a diverse range of food resources to fauna. Plant selection that provides resources for limited fauna types/species is to be avoided.

1 credit - 90% of all plant species

**2 credits** - 100% of all plant species

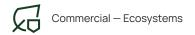
**Note:** In relevant climates, species selected specifically to allow solar access are excluded from the 90% or 100% requirement.

Climate change risk assessment report/statement from appropriately qualified professional.

Details of use of site prior to new development including predevelopment site photos and statement from environmental professional /registered landscape architect/related professional detailing ecological value of the site prior to development.

Details of existing use and pre and post refurbishment building envelope.

Landscape palette and statement from registered landscape architect.



### **Required Supporting Documentation**

1.3.8 Include green roofs or external green walls, incorporating native plants species, into the project. Species selection should be informed by an appropriately qualified professional and should be designed to improve ecological function. A maintenance plan and non-potable irrigation supply should also be in place. Consideration should also be given to orientation depending on climate zone. (2 credits)

Details on size, location and featured species. Statement from registered landscape architect and/or ecologist regarding how the green wall/roof will improve ecological function.

1.3.9 Include podium planting, incorporating native plant species, in the project. Species selection should be informed by an appropriately qualified professional and should be designed to improve ecological function. A maintenance plan and non-potable irrigation supply should also be in place.

Details on size, location and featured species. Statement from registered landscape architect and/or ecologist regarding how the green wall/roof will improve ecological function.

1.3.10 Incorporate community and productive gardens in the project including space for garden plots, communal or individual vegetable gardens.

Details on the location. maintenance and management of the community/productive gardens.

1.3.11 Include tap fixture and drain on habitable balconies to encourage opportunities for tenants to include and maintain vegetation.

Statement of compliance from developer with reference to building plans.

1.3.12 Rooftop and relevant ground level plantings (including where appropriate streetscape plantings) create canopy cover for 20% (1 credit) or 50% (2 credits) of the total site.

Landscape Plan and statement from Landscape Architect showing canopy coverage including rooftop.

1.3.13 Provide features that allow sheltering, breeding or refuge habitat for terrestrial and/or aquatic native fauna. Evidence from ecological professional, including details on habitat created and targeted species.

Statement from Ecologist.

1.3.14 Provide fauna habitat within the project through the installation of at least

- one of the following options:
  - · native bee boxes;
  - bird boxes: and/or
  - nest boxes.

These should be installed by an appropriately qualified professional and form part of a broader strategy for fauna habitat creation.

Details on amount and location. Statement from registered ecologist on how the bees/boxes will improve ecological function.

- 1.3.15 Demonstrate appropriate consideration of viable planting spaces by:
  - utilising appropriate media with low organic content (5% or less);
  - utilise appropriate species for planting which address functionality requirements; and
  - demonstrate appropriate consideration of soil depths for the proposed or existing plantings.

Statement from registered landscape architect.



# **Required Supporting Documentation**

1.3.16 Allocated a % of the site for deep planting:

1 credit - 15% of site 2 credits - >20% of site

**1.3.17** Contribute green space significantly in excess of the planning authority requirements for green space.

Credits are to be allocated pro-rata for each 20% in excess of local government requirements and 5 credits for 100% in excess of local government requirements. This is capped at a maximum of 5 credits. Stringent design guidelines or other protective measures to secure the use of private land for open space and flora and fauna purposes may also be applicable and contribute to the green space calculations for EnviroDevelopment purposes (however, if the longevity of such measures is likely to be less than through other means there may need to be a discount factor used in the calculations)

**Note:** Credits can be claimed if evidence is provided of off-site land holdings, however this land holding can only be claimed once and must have nature conservation value.

Statement from registered landscape architect.

When claiming credits under this category, a statement of compliance must be provided regarding the ongoing ownership and maintenance arrangements (in the form of an approved management plan) for this land to provide certainty about the longevity of its maintenance as green space.

# **ঔ** Waste

To achieve certification in the Waste element, a <u>project</u> must achieve:

- all of Essential action (2.1);
- 2.2.1 and for developers that retain operational ownership, achieve **two credits** from 2.2.2-2.2.5 under Post-construction phase (2.2).

# Innovation

The following criteria details the requirements for certification of the Waste element. However, EnviroDevelopment recognises that a project may include innovative sustainability measures which achieve an equivalent or greater sustainability benefit to a specific requirement. Innovation credits are awarded at the discretion of the National EnviroDevelopment Board of Management. Any claims for innovation credits must be accompanied by an outline of the measure and relevant supporting documentation to verify the sustainability benefit.

# 2.1 Essential action

**Intent:** To identify the most suitable opportunities for recycling of resources available to the site.

Requirement: Achieve the following:

### Criteria

**2.1.1** The contractor implements a comprehensive, project-specific, waste management plan for the pre-construction, civil works and construction phases of the project. At a minimum, the waste management plan should meet all legislative requirements and align with relevant waste targets (where set and applicable) and include the following:

- waste generation;
- waste systems;
- minimisation strategy;
- performance/reduction targets;
- bin quantity and size;
- collection frequency;
- waste contractors;
- waste management facilities shown on plans;
- · signage; and
- monitoring and reporting including frequency and method.

# ${\bf Required\,Supporting\,Documentation}$

Site waste management plan endorsed by the developer, with further statements from the engineer as appropriate. The plan must address each of the requirements for the preconstruction and construction phases.



### **Required Supporting Documentation**

2.1.2 Recycle or reuse a minimum of 90% (by weight or volume) of demolition, land clearing and civil works materials/products (including vegetative debris) on site. In the event that demolition, land clearing or civil works materials cannot be recycled on site, full details of the operators to be engaged (including all licences they hold to operate) and materials streams to be recovered as part of the off site activity must be provided.

Details of existing materials on site and arrangements and estimates of waste streams and generation.

#### Note:

- i. Hazardous materials (e.g. asbestos, contaminated soil) are excluded.
- ii. If reuse on site is not feasible, the establishment of partnerships which embrace industrial ecology principles is strongly encouraged.
- **2.1.3** Recycle or reuse at least **90%** of all built form construction waste (by weight or volume).
- **2.1.4** Manage and dispose/treat all hazardous substances, pollutants and contaminants in accordance with all legislative requirements. Where these materials are treated or used on site, that must occur in accordance with a sanctioned remediation process.

Evidence of a waste management plan. Quarterly reports, including waste records should be kept for compliance purposes.

Details of any on site treatment processes for hazardous substances, pollutants, contaminants or acid sulphate soils must be provided and such processes must be supported by approved State Agency requirements and laws.

# 2.2 Post-construction phase

**Intent:** To provide recycling opportunities and facilities for end users to reduce waste going to landfill.

Requirement: Achieve the following:

## Criteria

# **Required Supporting Documentation**

**2.2.1** Where waste infrastructure is required to be installed in public spaces, include separate waste receptacles for general and recyclable waste.

**Note:** Board discretion may be given if the local authority prohibits the provision of separate recycling receptacles.

Evidence in plans and statement of compliance from developer and local authority.

# Developers that retain operational ownership

Requirement: Achieve two of the following options:

- **2.2.2** Establish a plan for ongoing and regular engagement with tenants regarding waste minimisation and recycling. This should include:
  - regular updates on the centre's waste generation;
  - campaigns or an incentives program for tenants to increase recycling; and
  - dissemination of waste minimisation information."

Details of program and content.



Criteria	Required Supporting Documentation
<b>2.2.3</b> Dedicated storage for the separation, collection and recycling of waste is provided and is easily accessible by all tenants.	Evidence in plans and statement from local authority, architect or building designer.
2.2.4 Food waste disposer in kitchen areas.	Evidence in plans and statement from local authority, architect or building designer.
2.2.5 Provide on-site e-waste collection and disposal.	Statement of compliance from Developer detailing program.



To achieve certification in the Energy element, a <u>project</u> must achieve:

- all of the requirements under Climate responsive design (3.1);
- all of the requirements under Daylighting (3.2);
- all of the requirements under Lighting (3.3);
- 3.4.1 and **one credit** from 3.4.2-3.4.4 under HVAC (3.4);
- if the project includes any total enclosed or semienclosed carparks, **all** of the requirements under Carparks (3.5);
- if the project includes any lift systems, 3.6.1 under Lift systems (3.6); and
- all of the requirements under Reduction in greenhouse gas emissions (3.7).

# Innovation

The following criteria details the requirements for certification of the Energy element. However, EnviroDevelopment recognises that a project may include innovative sustainability measures which achieve an equivalent or greater sustainability benefit to a specific requirement. Innovation credits are awarded at the discretion of the National EnviroDevelopment Board of Management. Any claims for innovation credits must be accompanied by an outline of the measure and relevant supporting documentation to verify the sustainability benefit.

# 3.1 Climate responsive design

**Intent:** To ensure that the project is underpinned by a comprehensive strategy which considers climate responsive design to improve comfort levels for occupants.

Requirement: Achieve each of the following:

# Criteria

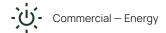
**3.1.1** The project must be planned and controlled through the development process to demonstrate that positive passive design outcomes are maximised.

# **Required Supporting Documentation**

Provide evidence that building orientation, including the positioning of fenestration/access points, and associated outdoor areas (as appropriate) have been/will be designed to encourage ideal solar orientation. This may include a site analysis of local climatic data (average monthly temperatures, humidity, rainfall, wind speed/direction), topography, solar access (including sun paths), overshadowing, glare and privacy.

 ${\bf 3.1.2}$  The project is designed to minimise extremities in temperatures, including negative microclimatic factors.

Statement from planner/architect/ designer/engineer with reference to specific examples.



# Criteria **Required Supporting Documentation** 3.1.3 The design of public spaces optimises microclimatic conditions at all times of Statement from planner/architect/ the year. designer/engineer with reference to specific examples. 3.2 Daylighting Intent: To ensure buildings provide good levels of daylight to reduce energy usage and provide psychological benefits to occupants. Requirement: Achieve each of the following: Criteria **Required Supporting Documentation** 3.2.1 Demonstrate how the design has considered and incorporated natural Statement from architect/designer. daylight into the project. This may include, but is not limited to: • light reflecting surfaces/colours to enhance the distribution of light to internal spaces; • provision of daylighting devices that provide natural daylight or diffused light to internalised spaces (e.g. clerestories, skylights or roof lights etc.); and/or • zoning of spaces so that those spaces that benefit from natural light are located near sources of light. 3.2.2 Glare from daylight is reduced across the nominated area through any Statement from architect/designer. combination of the following: • fixed shading devices shade the working plan, 1.5m in from the centre of the glazing, from direct sun at desk height (720mm AFFL) for 80% of standard occupancy hours; • blinds or screens are fitted on all glazing and atriums as a base building

 $\textbf{3.3.3} \ \textbf{Utilise efficient lighting for carparks and employ strategies to reduce energy usage. This may include but is not limited to the use of:}$ 

reflective diffusers;

provision; and/orperimeter lighting.

- timers; and/or
- motion sensors.

Evidence in masterplan or electrical plans with statement of compliance from engineer or developer.



# 3.3 Lighting

Intent: To increase the energy efficiency of lighting throughout the project.

Requirement: Achieve each of the following:

ri		

- 3.3.1 Provide efficient lighting in common areas, (e.g. street lighting, public spaces), such as Provide efficient outdoor lighting such as through utilising solar power, fluorescent or LED fittings.
- 3.3.2 Automated lighting control, including occupant detection and daylight adjustment is provided.
- 3.3.3 Utilise efficient lighting for carparks and employ strategies to reduce energy usage. This may include but is not limited to the use of:
  - reflective diffusers;
  - timers; and/or
  - · motion sensors.

# **Required Supporting Documentation**

Evidence in masterplan or electrical plans with statement of compliance from engineer or developer.

Evidence in electrical plans with statement of compliance from engineer or developer.

Evidence in masterplan or electrical plans with statement of compliance from engineer or developer.

# 3.4 HVAC

Intent: To increase the energy efficiency of HVAC systems throughout the project.t.

Requirement: Achieve the following:

# Criteria

# 3.4.1 Demonstrate how the design has considered and incorporated natural breezes, cross ventilation, thermal mass and other design elements relevant to the climate zone of the project to reduce the need for artificial heating and cooling.

# **Required Supporting Documentation**

Evidence in plans with statement from architect.

# Requirement: Achieve one of the following options:

- 3.4.2 The HVAC system in each separate enclosed space within the nominated area is designed to be automatically shut down when not in use.
- 3.4.3 The HVAC system is designed to allow a wider temperature control band when not in use (minimum of an additional two degrees in each direction is
- 3.4.4 Install carbon dioxide monitoring devices to single HVAC systems which have a capacity over 20kW.

# Evidence in electrical plans with statement of compliance from

mechanical engineer.

- Evidence in electrical plans with statement of compliance from mechanical engineer.
- Evidence in electrical plans with statement of compliance from mechanical engineer.



# 3.5 Carparks

**Intent:** To reduce the energy usage associated with ventilating carparks within buildings.

Requirement: Achieve each of the following

Criteria	Required Supporting Documentation
<b>3.5.1</b> Install carbon monoxide monitoring/controls to carpark exhaust systems.	Evidence in electrical plans with statement of compliance from engineer.
<b>3.5.2</b> 25% of the total enclosed/semi-enclosed carpark by area is naturally ventilated, or 50% of the total enclosed/semi-enclosed carpark has either passive supply or passive exhaust.	Statement from engineer and evidence in plans.

# 3.6 Lift systems

Intent: To reduce the energy usage of lift systems within buildings.

Requirement: Achieve the following:

# Criteria

# Required Supporting Documentation

**3.6.1** Where lifts are installed in the project, demonstrate consideration of lift power systems that are energy efficient and environmentally friendly. This includes but is not limited to:

- use of regenerative drives;
- machine room-less elevators;
- dispatch control systems;
- intelligent automation; and/or
- stand-by modes.

Evidence in electrical plans with statement of compliance from engineer or developer.



# 3.7 Reduction in greenhouse gas emissions

Intent: TTo reduce greenhouse gas emissions within the project.

Requirement: Achieve the following:

Criteria

<b>3.7.1</b> Reduce greenhouse gas emissions within the <u>project</u> by at least 20% more	Statement from engineers
than required under relevant Federal and State government regulatory means.	energy requirements of the
This could be achieved through:	and the energy savings co
	to regulatory requirements

- energy efficient appliances and fixtures;
- reduction through design; and/or
- demand/behavioural management.

3.7.2 Utilise renewable energy source/s or suppliers to supplement energy usage

Note: Requirements under 3.4.2 can help to achieve requirements under 3.4.1.

Statement from engineer showing the energy requirements of the project and the energy savings compared to regulatory requirements (i.e. calculations on the energy balance).

**Required Supporting Documentation** 

Evidence in electrical plans with statement of compliance from engineer or developer or evidence of supply contract.

# Materials

To achieve certification in the Materials element, a <u>project</u> must achieve:

- all requirements from 'Healthy buildings' (4.1.1 4.1.2) across the entire project
- three requirements from 'Civil works' (4.2.1-4.2.4) across the entire project or meet 4.2.9 under Environmentally responsible materials (4.2); and,
- three requirements from 'Built form' (4.2.5-4.2.8) across the entire project or meet or 4.2.9 under Environmentally responsible materials (4.2).

# Innovation

The following criteria details the requirements for certification of the Materials element. However, EnviroDevelopment recognises that a <u>project</u> may include innovative sustainability measures which achieve an equivalent or greater sustainability benefit to a specific requirement. Innovation credits are awarded at the discretion of the National EnviroDevelopment Board of Management. Any claims for innovation credits must be accompanied by an outline of the measure and relevant supporting documentation to verify the sustainability benefit.

# 4.1 Healthy buildings

**Intent:** To increase the use of finishes and products which minimise the levels of emissions in buildings.

Requirement: Achieve each of the following:

### Criteria

- **4.1.1** Use <u>low emission</u> products on 90% of internal surfaces. This includes:
- low emission paints;
- low emission sealants;
- · low emission adhesive; and
- low emission floor coverings.
- **4.1.2** All composite and engineered wood products (including exposed and concealed applications) comply with the following formaldehyde emissions levels (or equivalent):
  - panels with Particleboard base: E1 or better
  - panels with MDF base: E0 or better
  - other engineered wood products (LVL, Glulam, CLT, plywood etc): better than E0

# Required Supporting Documentation

Statement from developer and architect and/or interior decorator as applicable, stating how this requirement has been met. Details including product name, number and data sheet should also be provided.

Statement from developer and architect and/or interior decorator as applicable, stating how this requirement has been met. Details including product name, number and data sheet should also be provided.

# 4.2 Environmentally responsible materials

Intent: To promote the use of environmentally responsible materials in the project.

# Criteria

# **Required Supporting Documentation**

# Civil works

#### 4.2.1 Roads

95% of constructed roads use one or more of the following materials:

- a. concrete with >≥30% supplementary cement materials or ≥30% of recycled aggregate and utilising a minimum 50% captured or reclaimed water;
- b. asphalt which contains at least 10% reclaimed asphalt pavement (RAP) content (or the maximum allowable RAP content for the application);
- c. warm mix asphalt replacing 40% by weight of hot mix asphalt; and/or
- d. recycled materials used for road base or sub-base.

Statement from supplier and supporting technical information.

#### 4.2.2 Services

95% of constructed services infrastructure use one or more of the following materials:

- a. PVC content is reduced to zero through replacement with alternative materials;
- b. PVC content is sourced from an ISO 14001 certified supplier;
- c. concrete pipes with ≥30% supplementary cement materials or ≥30% of recycled aggregate and utilising a minimum 50% captured or reclaimed water; and/or
- d. recycled plastic piping.

Statement from quantity surveyor, engineer and/or supplier and supporting technical information.

## 4.2.3 Hard landscaping

95% of constructed hard landscape materials use one or more of the following materials:

- $a.\ reused\ or\ salvaged\ materials;$
- b. materials which have a recycled content (e.g. park furniture made from recycled plastic); and/or
- c. concrete with  $\geq$ 30% supplementary cement materials or  $\geq$ 30% of recycled aggregate and utilising a minimum 50% captured or reclaimed water.

Statement from supplier and supporting technical information.

# 4.2.4 Soft landscaping

Throughout the project:

- a. any vegetative debris from the site is mulched and reused; and  $% \left( 1\right) =\left( 1\right) \left( 1\right) \left$
- b. any non-contaminated topsoil is stockpiled and reused within the site.

Statement from landscape architect, including details of quantities, uses and attributes.

### **Required Supporting Documentation**

### **Built form**

#### 4.2.5 Structure

The structure of the built form (both above and below ground) uses one or more of the following materials:

a. concrete with ≥30% supplementary cementious materials or ≥30% of recycled aggregate and utilising a minimum 50% captured or reclaimed water;

**Note:** Where structural integrity is an issue, the percentage should reflect the highest allowable replacement to be incorporated.

- b. 80% of non-structural steel with a recycled content ≥15% or an Environmental Product Declaration complying with EN15804;
- c. 60% of structural steel from a supplier who is both ISO14001 compliant and a member of the World Steel Association's Climate Action Program;
- d. pre-cast panels with ≥15% supplementary cement materials;
- e. structural timber which is certified to a PEFC Programme for Endorsement of Forest Certification) standard such as AFS (Australian Forestry Standard) or FSC (Forest Stewardship Council) standard; and/or covered by an Environmental Product Declaration complying with EN15804;
- f. bricks containing a recycled content of at least 25% or an Environmental Product Declaration complying with EN15804; and/or
- g. reused materials (post-consumer) are utilised for ≥30% of the structure.

Statement from supplier and supporting technical information.

# 4.2.6 Envelope/linings

The building envelope uses one or more of the following materials:

- a. timber window frames which are PEFC (e.g. <u>AFS</u>) or <u>FSC</u> accredited/endorsed;
- b. aluminium windows which contain ≥20% recycled aluminium or glass by mass;
- c. plasterboard consists of ≥10% recycled gypsum; and/or
- d. plasterboard consists of recycled paper.

# 4.2.7 Services

Building services achieve one of the following:

- a. PVC content is reduced to zero through replacement with alternative materials;
- b. PVC content is sourced from an ISO 14001 certified supplier; and/or
- c. alternative products are used in preference to sheet metal.

Statement from quantity surveyor, engineer and/or supplier and

supporting technical information.

Statement from supplier and supporting technical information.

## 4.2.8 Furniture, fixtures, equipment and finishes

Furniture, fixtures, equipment and finishes uses at least one of the following:

- a. underlay consists of 95% recycled product;
- b. minimum 50% of the carpet has a rating of level 2 or greater under the Australian Carpet Classification Scheme Environmental Classification Scheme;
- c. joinery is PEFC (e.g. AFS) or FSC certified/endorsed; and/or
- d. materials which have a recycled content of ≥60%

Statement from supplier and supporting technical information.



# **Required Supporting Documentation**

# Alternative compliance

**4.2.8** Use lifecycle assessment (LCA) to quantify the environmental performance of materials selected for the project. At a minimum, the LCA(s) should be in accordance with:

- EN 15978 and demonstrate a combined 20% weighted improvement against standard practice in environmental performance using weightings that comply with the Building Products Innovation Council's lifecycle Inventory Data Protocol; or
- ISO 14044 and EN15978 and demonstrate a 20% improvement in environmental performance in Global Warming Potential and three other environmental impact categories against standard practice, expressed in impacts per functional unit. As required by the standards, the functional unit should reflect the core purpose of the development (kgCO2e/occupant/year). Alternatively, a lifecycle assessment in accordance with the above conditions can be provided in lieu of any of the options outlined under 4.1.1 4.1.8.

#### OR

80% of procured materials have an Environmental Product Declaration (EPD) or are certified under a recognised environmental certification scheme.

Lifecycle assessment of relevant products and details of quantities and uses within the project.

# OR

EPDs and/or certifications.

# **Water**

To achieve certification in the Materials element, a <u>project</u> must achieve:

- 5.1.1 under Reduction in potable water demand (5.1);
- all of the requirements under Irrigation requirements (5.2).

# Innovation

The following criteria details the requirements for certification of the Water element. However, EnviroDevelopment recognises that a project may include innovative sustainability measures which achieve an equivalent or greater sustainability benefit to a specific requirement. Innovation credits are awarded at the discretion of the National EnviroDevelopment Board of Management. Any claims for innovation credits must be accompanied by an outline of the measure and relevant supporting documentation to verify the sustainability benefit.

# 5.1 Reduction in potable water demand

Intent: To reduce potable water consumption within buildings.

Requirement: Achieve the following:

# Criteria

**5.1.1** Reduce <u>potable water</u> usage within the project (excluding common area irrigation requirements captured in 5.3.1) by at least 20% more than required under relevant Federal and State government regulatory means.

This may be achieved by any or a combination of the following means:

- stormwater harvesting;
- plumbing of recycled water reticulation (such as dual reticulation facilitating the reuse of treated effluent water);
- smart submetering that allows tenants to monitor their water usage;
- greywater reuse (e.g. plumbing to facilitate reuse of greywater on site);
- rainwater harvesting (e.g. collection of rainwater in tanks from roof runoff);
   and/or
- water use efficiency (e.g. fittings with a higher WELS rating than mandated through regulation, rainwater tanks with larger capacity than mandated)...

# Required Supporting Documentation

Certification by engineer or local government engineer or development assessment officer or other appropriately qualified professional (e.g. through water balance calculations and hydrological modelling and a statement) that sufficient stormwater will be available and that the civil works will be constructed in such a way as to facilitate its harvest and use. (Such infrastructure should be constructed as part of the civil works.)

Worked calculations showing how initiatives will achieve at least 20% reduced potable water usage compared to regulatory requirements.

# 5.1 Reduction in potable water demand

**Intent:** To reduce the use of <u>potable water</u> for irrigation purposes in the public realm.

Requirement: Achieve the following:

#### Criteria

 $\textbf{5.2.1} \, \textbf{Use drought tolerant species which have no irrigation requirements for the public realm.}$ 

Where irrigation is required either for the purposes of establishment or for ongoing watering, water should be supplemented from a non-potable source including through:

- stormwater harvesting (e.g. broad scale collection of stormwater runoff for use in irrigation);
- plumbing of recycled water reticulation (such as dual reticulation facilitating the reuse of treated effluent water);
- greywater reuse (e.g. plumbing to facilitate reuse of greywater on lot);
- rainwater harvesting (e.g. collection of rainwater in tanks from roof runoff); and/ or
- use of underground water sources.

**Note:** the following exemptions may apply:

- <u>potable water</u> used during the establishment phase (maximum establishment phase is considered three years for trees, two years for shrubs and one year for herbaceous cover); and
- <u>potable water</u> used to irrigate non-commercial food production gardens if accompanied by an effective irrigation minimisation strategy."

# $Required \, Supporting \, Documentation \,$

Landscape palette and statement from landscape architect.

Certification by engineer or local government engineer or development assessment officer or other appropriately qualified professional (e.g. through water balance calculations and hydrological modelling and a statement) that sufficient nonpotable water will be available and that the civil works will be constructed in such a way as to facilitate its harvest and use. (Such infrastructure should be constructed as part of the civil works.)

If using an underground water source, certification of bore licence and capacity should be provided. Must also show proof of recharge (by hydrogeologist) and water balance calculations to show that there will be no net drain to aquifer. Where irrigation is sourced from a recycled water or grey water supply, a soil management plan must be provided.

If potable water is used to irrigate noncommercial food production gardens, an irrigation minimisation strategy must be provided.

Irrigation plan or statement from landscape architect regarding irrigation methods.

Statement from registered landscape architect.

Statement from registered landscape architect.

5.2.2 Demonstrate that irrigation will be delivered via the most efficient system for that situation. This could include integrated sensors or weather monitoring. Water should be directly applied to the vegetation to limit evaporation, runoff or wastage.

5.2.3 Where sandy or clay soils are present in the public realm, soil is ameliorated to increase the effectiveness and efficiency of irrigation.

5.2.4 Mulch (at a minimum depth of 75mm) is applied to planted areas and maintained

# ്<sup>റ്റ</sup> Community

To achieve certification in the Materials element, a <u>project</u> must achieve:

- all of the requirements under Essential actions (6.1); and
- the requirements of **three** of the following sections:
- Community engagement (6.2)
- · Care for Country (6.3)
- Corporate social responsibility (6.4)
- Efficient and accessible transport (6.5)
- Engaging and inclusive public realm (6.6)
- Community prosperity (6.7)
- Healthy and active communities (6.8)

# Innovation

The following criteria details the requirements for certification of the Community element. However, EnviroDevelopment recognises that a project may include innovative sustainability measures which achieve an equivalent or greater sustainability benefit to a specific requirement. Innovation credits are awarded at the discretion of the National EnviroDevelopment Board of Management. Any claims for innovation credits must be accompanied by an outline of the measure and relevant supporting documentation to verify the sustainability benefit.

# 6.1 Essential actions

Requirement: Achieve each of the following:

# Criteria

# **6.1.1** Demonstrate that the project is driven by a clear vision, with defined environmental, economic, social sustainability and liveability goals including measurable performance targets.

**6.1.2** Demonstrate how the project has been designed to encourage a safe environment, reduce crime and encourage positive interaction between residents/ employees and other local people using the area, according to Crime Prevention Through Environmental Design (CPTED).

# **Required Supporting Documentation**

Evidence of project vision and goals with corresponding measurable performance targets.

Evidence in plans, and statement from planner.

# 6.2 Community engagement

**Intent:** To proactively and meaningfully engage in effective and informed consultation with the local community.

**Requirement:** Achieve **each** of the following:

Criteria	Required Supporting Documentation
<b>6.2.1</b> Demonstrate efforts to proactively engage with members of the existing community prior to application lodgement who may have an interest in the project through the preparation of a community engagement plan which outlines a schedule of engagement activities. Evidence should be provided that feedback sought has been considered, and incorporated where feasible and appropriate	Consultation/stakeholder engagement strategy.
<b>Note:</b> If project is purchased by applicant AFTER development approval has been given, consideration may be given if efforts are made immediately to engage with community.	
<b>6.2.2</b> Document evidence that comprehensive community feedback has been actively sought and considered, and incorporated where feasible and appropriate.	Concise report outlining methods and results of research on local community needs and wishes and how they have been considered in the project. Report should also include a schedule of submissions.
<b>Requirement:</b> Achieve at least <b>two credits</b> from the following options, or identify other actions appropriate to the local context:	
<b>6.2.3</b> Facilitate local community grants programs.	Details of programs including financial investment and timeframes.
<ul> <li>6.2.4 Involve inclusive employment practices in the project by involving the practices by involving the following in construction activities:</li> <li>local trainees;</li> <li>mature aged apprentices; or</li> <li>people with disabilities.</li> </ul>	Details including arrangements and planned activities and timeframes.
<b>6.2.5</b> Engage with local environmental groups/catchment organisations for ongoing community-based environmental restoration and maintenance activities.	Details including arrangements and planned activities and timeframes.
<b>6.2.6</b> Provide or support an existing resource (e.g. <u>community development officer</u> or program) to facilitate and support community development.	Details including responsibilities, level of commitment and hours of commitment.

# 6.3 Care for Country

**Intent:** Details of programs including financial investment and timeframes.

Criteria	Required Supporting Documentation
<b>6.3.1</b> Demonstrate proactive engagement with members of the local First Nations People commencing prior to application lodgement who may have an interest in the project through the preparation of a First Nations engagement plan which outlines an ongoing schedule of consideration and consultation throughout the project.	Consultation/stakeholder engagement strategy.
<b>6.3.2</b> Demonstrate incorporated initiatives derived from ongoing consultation with First Nations People.	Evidence of implementation through list of guiding activities.

# 6.4 Corporate social responsibility

**Intent:** To ensure the developer behind the project has implemented corporate social responsibility measures.

Requirement: Achieve two of the following:

Criteria	Required Supporting Documentation
<b>6.4.1</b> Establish and implement a clearly formulated corporate social responsibility strategy. The strategy should have clear goals set against a timeline of activities and implementation actions.	Details including schedule, purpose and nature of sponsorship/support.
<b>6.4.2</b> Establish and implement a company Modern Slavery Statement.	Modern Slavery Statement
<b>6.4.3</b> Achieve certification in a corporate social responsibility rating tool (i.e. B Corp certification).	Evidence of certification, including measures achieved.

# 6.5 Efficient and accessible transport

 $\textbf{Intent:} \ \textbf{To reduce reliance on private cars as the primary mode of transport.}$ 

Requirement: Achieve the following:

Criteria	Required Supporting Documentation
<b>6.5.1</b> Demonstrate encouragement of active transport options amongst the community through design considerations and community education.	Provide evidence of educational material to be distributed to residents/ occupants highlighting active transport opportunities including routes and potential time savings for different modes (i.e. 5 minute shortcut for cyclists on this shared path).

## **Required Supporting Documentation**

**Requirement:** Achieve at least two credits from the following options:

## 6.5.2 Alternative transport parking

Alternative transport (bicycle, electric scooter etc) facilities (including secure storage and end of trip facilities) are provided for 5% of staff, and one per 500m² of floor space for visitors.

Evidence in plans, and statement from masterplanner and developer stating how the requirements have been met.

# 6.5.3 Pathways

Provide connecting, safe, attractive and well-lit pathways running wholly in public spaces (including streets and open spaces), directly connecting residential and commercial areas to local facilities and providing links between areas. Paths should have some areas of adjacent shade, shelter, seating and water fountains and connect with paths in neighbouring areas. Way-finding signage should also be provided for other destinations and focal points.

Evidence in plans, and statement from landscape architect, developer and engineer stating how the requirements have been met.

# 6.5.4 Public transport

Demonstrate access to public transport, such that 75% of dwellings are within:

- 400m walking distance of a bus stop;
- 800m walking distance from a railway station or line haul station; and/or
- 1,200m walking distance from a line haul station located within a town centre.

The stop/station must be serviced by at least ten services per weekday (by the time the buildings within the project are 50% occupied) to local facilities or other service centres or connecting transport systems. Legible direction signage to public transport stops is provided at key locations.

Evidence of existing transport location(s) and frequency of service. If public transport stop is proposed, details of proposal to local government and negotiations to date should be provided.

# 6.5.5 Shared transport

Provide a community transport network such as car share, car pool, community minibus, electric scooters/bikes to provide connectivity for the community.

Evidence including arrangements and frequency.

## 6.5.6 Efficient vehicles

Provide parking for low-emitting, zero emitting, fully electric and fuel-efficient vehicles at all community facilities and retail/commercial businesses within the project for 20% of the total vehicle parking capacity of each site. Parking to include electric vehicle charging infrastructure.

Evidence including the location and number of parks.

# 6.6 Engaging and inclusive public realm

**Intent:** To ensure the delivery of a high quality public realm which provides an attractive, inclusive, non-discriminatory and safe environment for the community to meet and engage.

Requirement: Achieve the following:

#### Criteria

# **6.6.1** At least two designated places within the centre with direct physical connection to the natural environment which:

- are a minimum size each of 25m<sup>2</sup>;
- are universally accessible and well lit;
- are located to avoid noise, odour and air pollution;
- a minimum of 30% of the area of the public realm is soft landscaping;
- · includes seating;
- · includes shaded areas; and
- are screened from prevailing winds.

### **Required Supporting Documentation**

Evidence in plans and statement from landscape architect and architect.

# 6.7 Community prosperity

**Intent:** To ensure that the project makes a contribution to the local economy in which it sits, having regard to enhancing the number and range of employment opportunities.

Requirement: Achieve the following:

# Criteria

# **6.7.1** Develop a community economic/employment strategy with measurable outcomes which identifies:

- economic goals and priorities for the community;
- employment targets and the job balance ratio;
- activities to be provided within the project e.g. retail, industrial, commercial or community based;
- socio-economic profile of the host local government area (based on at least the last two census);

### Note

- where there have been local government amalgamations, define using a similar area
- how the project will contribute to the host local government area's socioeconomic profile; and
- net percentage increase in the number of jobs in the local area where the project replaces productive uses (e.g. redevelopment of an industrial area).

# **Required Supporting Documentation**

Statement of compliance from developer and evidence of community economic/employment strategy and implementation plan.

# 6.8 Healthy and active communities

**Intent:** To design and deliver communities which promote community-based physical activity and support healthy lifestyle behaviours.

**Requirement:** Achieve at least **two credits** from the following options:

Criteria	Required Supporting Documentation
<b>6.8.1</b> Provide safe and direct access to the project for pedestrians, cyclists and public transport vehicles.	Evidence in plans and statement from planner.
<b>6.8.2</b> Apply urban design principles to ensure that there is an interaction or active frontage with a street to encourage community connection and passive surveillance.	Evidence in plans and statement from planner.
<b>6.8.3</b> Ensure the location and management of parking does not undermine the urban design principles for active streets, comfort and safety for pedestrians.	Evidence in plans and statement from planner.

# Glossary

Affordable in the context of residential property means:

- a. the average weekly rent payable by occupiers for a residence in the local region is equal to or less than 30% of the median household income for the local region; and
- b. the average weekly home loan repayment payable by owner occupiers for a residence in the local region is equal to or less than 30% of the median household income for the local region where weekly mortgage repayments are calculated on the basis that the initial loan was for an amount equal to 90% of the purchase price for a term of 30 years and the interest rate is equivalent to the standard variable home loan rate charged by the project developer's financial institution.

AFFL means above finished floor level.

AFS means Australian Forestry Standard.

**Appropriately qualified professional** means a person or persons with tertiary qualifications or equivalent in the relevant area to the satisfaction of the EnviroDevelopment Board of Management.

**ARI** means average recurrence interval; the average or expected value of the periods between exceedances of a given rainfall total accumulated over a given duration.

**Brownfield site** means land within an urban area, which at the time of purchase, a minimum of 50% of the site had been previously built on.

**Building Code of Australia** means Volumes One and Two of the National Construction Code, being the set of technical provisions for the design and construction of buildings and other structures, produced and maintained by the Australian Building Codes Board (ABCB) on behalf of the Australian Government and State and Territory Governments.

**Building Products Innovation Council** means the national body representing Australia's building product associations and developer of the <u>Building Products Life Cycle Inventory</u>.

**Building Products Lifecycle Inventory Data Protocol** means the method and database developed by the <u>Building Products Innovation Council</u> for life cycle assessment of building products.

Climatic zones means those defined as per the Building Code of Australia.

**Communal uses** means facilities and spaces within a project that are designed and constructed for communal use by owners, occupiers, residents and employees (as applicable).

**Community Development Officer** means a person engaged to oversee a range of practices to service members of the community and increase liveability and social interaction.

**Community facilities** includes community halls, community centres, recreational clubs, parkland and other facilities designed and constructed for communal use by owners, occupiers, residents and employees (as applicable).

COP means coefficient of performance of air conditioning systems.

**CPTED** means the Crime Prevention Through Environmental Design strategy for the local government area or State (as applicable) in which the Project is located, being the strategy which outlines how physical environments can be designed in order to lessen the opportunity for crime. If a CPTED strategy is not in place for the local government area or State in which the Project is located, then the CPTED strategy for Queensland will be the relevant document.

Deep planting means an area dedicated to the protection and establishment of significant landscape trees.

**Design guidelines** means an enforceable system of design and related principles whether operating under contract, deed, covenant, architectural and landscape code for body corporates or some other means satisfactory to the EnviroDevelopment Board of Management. The developer may be asked to demonstrate active design guideline enforcement.

**Environmental weed** is a plant that invades native ecosystems and adversely affect the survival of indigenous flora and fauna. They may have significant economic and social impacts, as well as environmental impacts, including reduction in biodiversity.

EER means the energy efficiency ratio relating to the performance of air conditioning systems.

EPBC Act means Environmental Protection and Biodiversity Act 1999, as amended or replaced from time to time.

FSC means Forest Stewardship Council.

**Green Infrastructure** means a network of green spaces and planting, designed and managed to support the liveability, sustainability and resilience.

**IUCN Redlist** means the index compiled by the International Union for Conservation of Nature to identify and document plant and animal species most in need of conservation attention if global extinction rates are to be reduced, as amended or replaced from time to time.

**Key worker** is a person who is employed as an emergency service worker (police, ambulance, fire brigade etc), nurse or educator.

**Line haul station** means a a public transport interchange located on a fixed line public transport corridor, such as heavy rail line, light rail line or busway.

Locally native means native plants which are endemic to the area.

Low emission adhesives means adhesives which meet the following VOC limits:

- Indoor Carpet Adhesives <50g/L
- Carpet Pad Adhesives <50g/L
- Outdoor Carpet Adhesives <150g/L
- Wood Flooring Adhesive <100g/L
- Rubber Floor Adhesives <60g/L
- Subfloor Adhesives <50g/L
- Ceramic Tile Adhesives <65g/L
- VCT and Asphalt Tile Adhesives <50g/L
- Dry Wall and Panel Adhesives <50g/L
- Cove Base Adhesives <50g/L
- Multipurpose Construction Adhesives <70g/L
- · Structural Glazing Adhesives <100g/L
- Single Ply Roof Membrane Adhesives <250g/L

Low emission floor coverings means floor coverings which have maximum VOC limit of <0.5mg/m²/hr (14 days).

Low emission paints means paints which have a VOC limit of <50g/L.

Low emission sealants means sealants which meet the following VOC limits:

- Architectural <250g/L</li>
- Marine Deck <760q/L
- Nonmembrane Roof <300q/L
- · Roadway <250q/L
- Single-Ply Roof Membrane <450g/L
- ·Other <420g/L

**MUSIC** means the Model for Urban Stormwater Improvement Conceptualisation simulation software which simulates urban stormwater systems operating at a range of temporal and spatial scales, catchments and modelling time steps.

**National Construction Code** means the National Construction Code published by the Australian Building Codes Board comprising the Building Code of Australia (Volumes One and Two) and the Plumbing Code of Australia (Volume Three) as amended or replaced from time to time.

**Non-metropolitan sites** means projects that are located in areas, towns and other localities outside the boundaries of capital cities and major urban centres.

**Potable water** means water of a quality suitable for drinking, cooking and personal bathing having regard to the Australian Drinking Water Guidelines developed by the National Health and Medical Research Council and amended or replaced from time to time.

Project means the development which is the subject of the application for EnviroDevelopment.

Public spaces means land that is publicly accessible but must be more than just road.

RAP means reclaimed asphalt pavement.

**Significantly modified** means land which has previously been utilised for intensive uses and has little or limited ecological value.

**Statement of compliance** means a statutory declaration or other form of written statement by the developer of the <u>project</u> or a senior project representative engaged by the developer of the <u>project</u> which sets out the particular facts and circumstances and details the level of compliance with the criteria.

Threatened species means as listed under the <u>EPBC Act</u> or <u>IUCN Red List</u> or legislation for the State in which the <u>project</u> is located.

VOC means volatile organic compounds.

Weighting of Environmental Impacts in Australia means the report produced to establish a toolkit of resources that will permit comprehensive Life Cycle Assessment of building and construction materials and products, building elements and assemblies, and whole buildings in Australia. The report outlines the approach taken to developing a set of regionally relevant and Australian average weighting factors, which reveal how Australian stakeholders subjectively judge the relative importance of different environmental impacts in different locations/climates around Australia.

# **Notes**

# Checklist



# EnviroDevelopment Head Office:

GPO Box 2279, Brisbane Qld 4001 **E:** info@envirodevelopment.com.au **T:** 07 3229 1589

envirodevelopment.com.au



